Clairemont Engaged

Clairemont Community Plan Update

Clairemont Community Plan Update Ad-hoc Subcommittee Meeting #3 March 14, 2017



WHAT IS THE SCHEDULE?



WHAT IS THE SCHEDULE?

- April Mobility/Park & Recreation
- April Workshop #1
- May Workshop review and input
- June Opportunity areas and urban design
- July Workshop #2
- Sept-Oct Identify land use scenarios
- Oct Workshop #3/Open House
- Nov Refine land use scenarios
- Dec Draft Plan



- Community-wide "need statements"
- Core values of the community
- Foundation for goals and recommendations
- Overall vision of the plan



CLAIREMONT PLAN

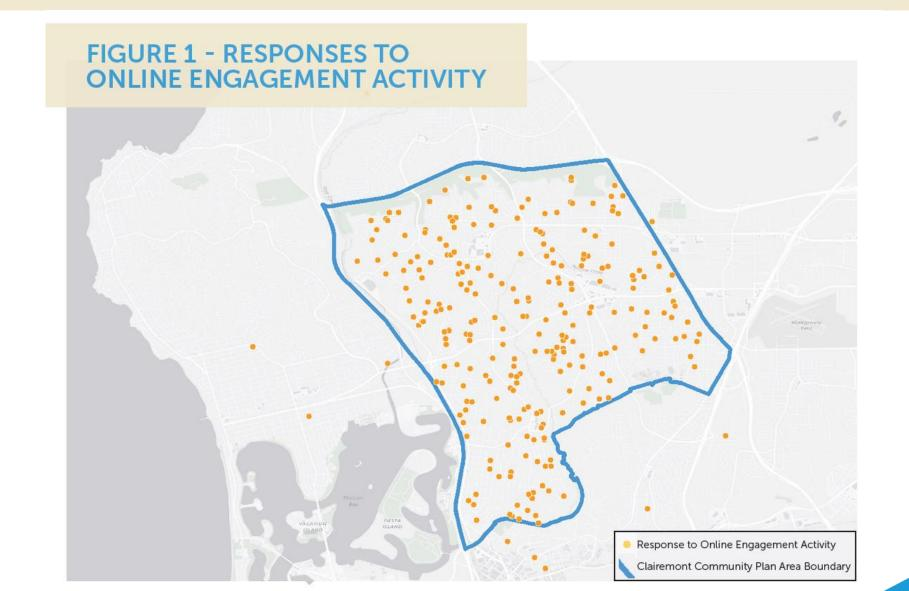
Welcome, Rod Sign Out

WHAT MATTERS MOST TO YOU?

Please drag and place the guiding principles in the order that is most important to you. The guiding principles closest to the top being most important, and those at the bottom being least important.

Please pick your preferred options and leave a comment: It Protection of canyons as community assets. 1 Parks and recreation facilities that serve the needs of the entire community. 1 Infrastructure and facilities to meet future growth. It Development that compliments neighborhood scale. It A diversity of new housing choices along transit corridors. It Safe and efficient facilities for cars, bicycles, pedestrians and transit. It Maintain single-family neighborhoods. It A community focus on sustainability. If Community identity that enhances Clairemont's sense of place and history.

Suggest your Guiding Principle



Results of Draft Guiding Principles

Rank	Draft Guiding Principles	
High	Protection of canyons as community assets.	
High	Parks and recreation facilities that serve the needs of the entire	
	community.	
Medium	Infrastructure and facilities to meet future growth.	
Medium	Maintain single-family neighborhoods.	
Medium	Development that compliments neighborhood scale.	
Medium	Safe and efficient facilities for cars, bicycle, pedestrians, and transit.	
Medium	A community focus on sustainability.	
Low	Community identity that enhances Clairemont's sense of place and	
	history.	
Low	A diversity of new housing choices along transit corridors.	



Suggestions for Other Guiding Principles

Draft Guiding Principles	Suggestions for Other Guiding Principles
Protection of canyons as community assets.	Protect creeks
Parks and recreation facilities that serve the needs of the entire community.	 Libraries that serve as gathering areas High quality schools
Infrastructure and facilities to meet future growth.	 Undergrounding of utilities Street repair: Fixing potholes and resurface roads Utilities that meet existing and future needs
Maintain single-family neighborhoods.	• same
Development that compliments neighborhood scale.	 Maintain existing height limit
Safe and efficient facilities for cars, bicycle, pedestrians, and transit.	 Bike lanes, sidewalks to improve connectivity. Including to Mission Bay, shopping centers, transit, and neighborhoods. Traffic congestion and prioritize cars
A community focus on sustainability.	Provide more trees
Community identity that enhances Clairemont's sense of place and history.	 Family/locally-owned businesses rather than chain/big-box stores. Embrace diversity
A diversity of new housing choices along transit corridors.	 Affordable housing Infill/mixed-use/transit-oriented development

SD

Online Activity #1 Clairemont's Identity

- Diverse and family-friendly
- Central location to the rest of San Diego
- Roots in a post-war suburb of single-family residences
- Affordable community home to many working/middle class people





- Protection of canyons and creeks as community assets
- Parks and recreation facilities that serve the needs of the entire community
- Infrastructure and public facilities that meet existing needs and future growth
- Maintain single family neighborhoods



- Development that compliments neighborhood scale
- Safe and efficient facilities that improve connectivity for cars, bicycles, pedestrians, and transit
- A community focus on sustainability and urban greening
- Community identity that enhances Clairemont's diversity, sense of place, and history
- Affordable, mixed-use housing choices along transit corridors

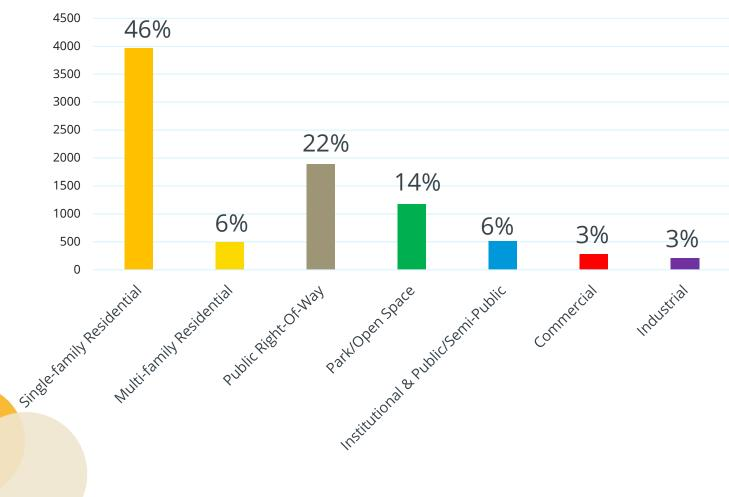


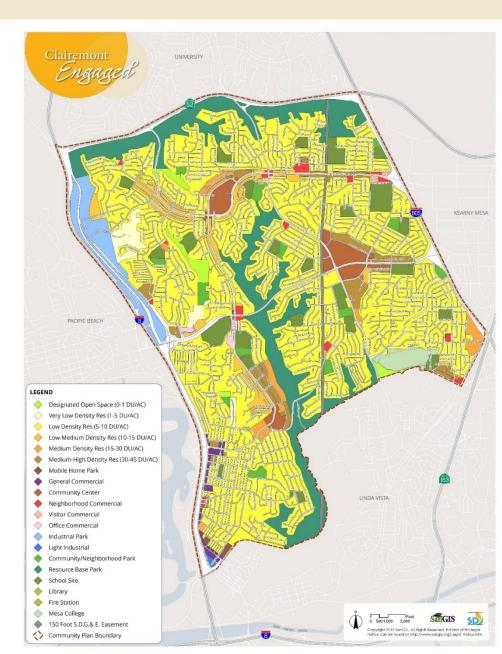
Input and Discussion

Do the draft guiding principles capture the core values and ideas raised?

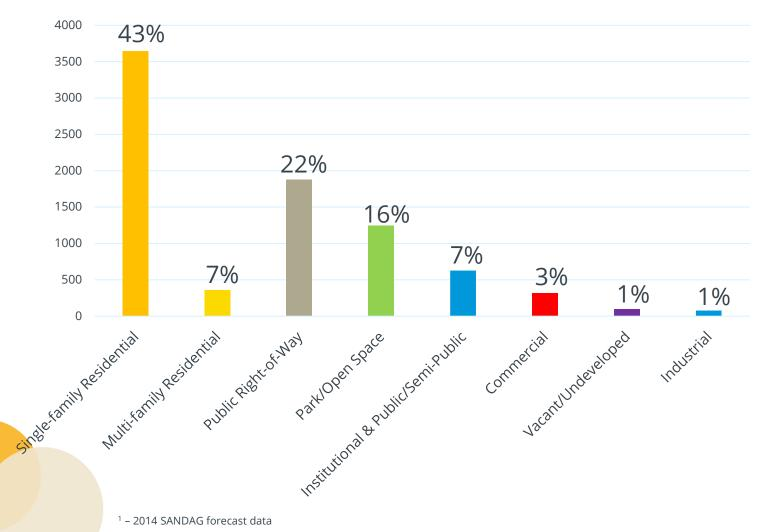


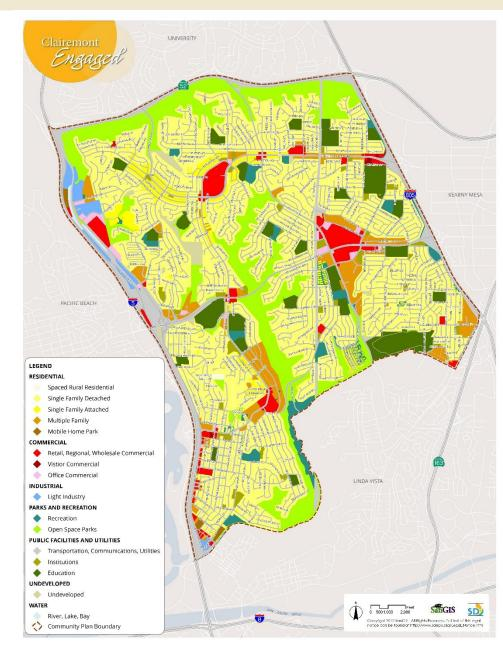
Adopted Community Plan-Designated Land Use Acreage





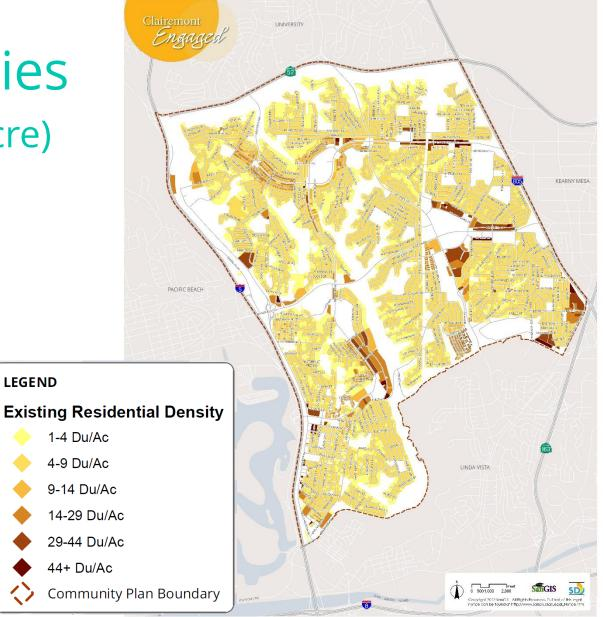




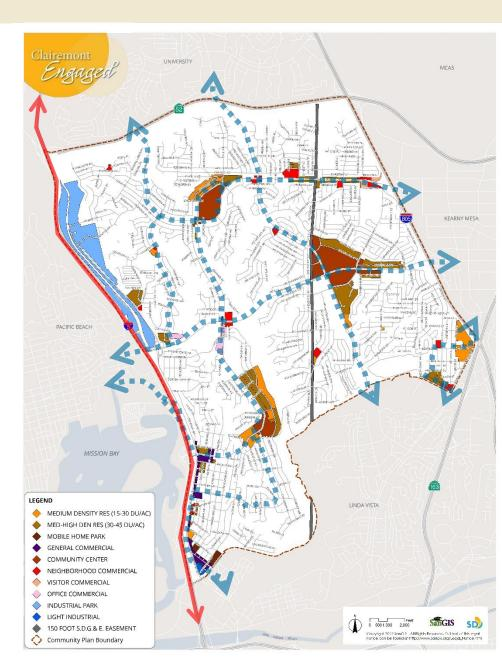


Existing Residential Densities

Shows densities (dwelling units per acre) of existing residential development

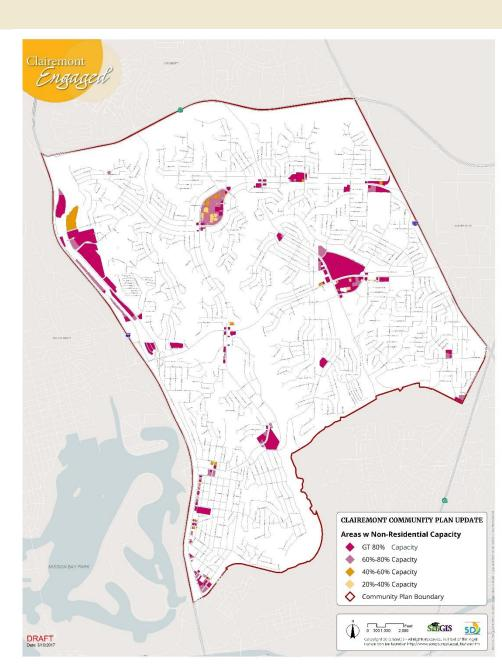


- Potential Focus Areas
- Reflects areas not likely to develop
- Shows areas with potential for residential capacity and industrial/commercial
- Potential areas in proximity to exisiting transit and Light Rail Transit (LRT).



Areas with Non-Residential Floor Area Capacity

Reflects areas that have that not maximized the non-residential floor area allowed by existing zoning



Input and Discussion

- Recognizing these conditions, where would we want to see change? Do we see any particular changes to land use?
- Are there areas in need of revitalization?
- Are there areas you would like to see preserved?





- Next Subcommittee Meeting Tuesday, April 11th
- Review existing conditions information for Mobility and Parks & Recreation
- Workshop #1 Scheduled for Saturday, April 22nd



HOW CAN I GET INVOLVED?



Visit www.clairemontplan.org

Contact Us

Marlon I. Pangilinan mpangilinan@sandiego.gov (619) 235-5293

Clairemont Engaged